

Access Compliance Report Public Rights-of-Way (Curb Ramps)



Data

8.3

2.8

N/A

Good

Intersection ID: 19931 Main Street: CARNEGIE BV **Cross Street: ASSEMBLY ST** Location: NE Initial Pass/Fail: Fail **Overall Compliance: No** 10 **ADA ID: 45DFF1DEEAA8** Ramp Type: Perp **Severity Score:**

Codes/Mitigation Info/Possible Solution

Field Measurements/Component Compliance

Yes

No

N/A

Yes

Compliance Description

Ramp Slope (%)

Ramp XSlope (%)

Flare Slope RT (%)

DWS Provided?

DWS Contrast?

DWS Length (in)

DWS Full Width?

DWS Offset (in)

Gutter Slope (%)

Gutter X Slope (%)

Painted X Walk2?

X Walk 2 Direction

X Walk 2 Width (in)

X Walk 2 Slope (%)

X Walk 2 X Slope (%)

Ramp inside XWalk2?

Clear Space to XWalk (in)

Storm Grate/Utility Type

Surface Condition? (G/P)

Storm Grate/Utility Hazard?

Clear Space?

Flare Traversable RT?

Flare Type RT

Data

97.0

47.0

N/A

No

To S

N/A

2.6

1.2

N/A

N/A

N/A

N/A

N/A

X Walk 1 X Slope (%)


Ramp inside XWalk1?

Road X Slope (%)

Any Obstructions?


Obstruction Type


Flare Traversable LT?



CARNEGIE BV Street 1 Name Stop Condition-Street 2 None N/A Street 2 Name Stop Condition-Street 1 N/A

Possible Solutions:	Compli	ance	Description
Remove & Replace Entire Ramp.	N/A	Ramp	Length (in)
	No	Ramp	Width (in)
	N/A	Flare	Type LT
	N/A	Flare	Slope LT (%)
	N/A	Flare	Traversable LT
	N/A	Landi	ng Length (in)
Surveyor Notes:	N/A	Landi	ng Width (in)
N/A	N/A	Landi	ng Slope (%)
	N/A	Landi	ng X Slope (%
	N/A	Landi	ng Curb? (Y/N
	N/A	Share	ed Landing?
PROW/ADA:	N/A	Gutte	er Ponding?
Not Found, R304.5.1, R304.5.3	N/A	Gutte	er Lip Ht (in)
· · ·	N/A	Paint	ed X Walk1?
		X Wa	lk 1 Direction
	N/A	X Wa	lk 1 Width (in)
		X Wa	lk 1 Slope (%)
		X Wa	lk 1 X Slope (%
	N/A	Ramp	inside XWalk
		Road	Slope (%)
		Doca	V Clana (0/.)





Total Cost:



N/A

1850.00