

Access Compliance Report Public Rights-of-Way (Curb Ramps)



Data

5.4

3.3

N/A

Intersection ID: 10023586 Main Street: CLEMS_BRANCH_DR Cross Street: N/A Location: S

ADA ID: 676F3A6C86DC Ramp Type: Perp Initial Pass/Fail: Fail Overall Compliance: No Severity Score: 10

Codes/Mitigation Info/Possible Solution

Field Measurements/Component Compliance

Yes

Yes

N/A

Compliance Description

Ramp Slope (%)

Flare Type RT

Ramp XSlope (%)

Flare Slope RT (%)

DWS Provided?

DWS Contrast?

DWS Length (in)

DWS Full Width?

DWS Offset (in)

Gutter Slope (%)

Gutter X Slope (%)

Painted X Walk2?

X Walk 2 Direction

X Walk 2 Width (in)

Flare Traversable RT?

Data

95.0

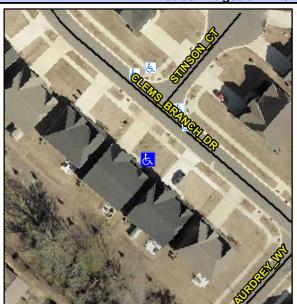
47.0

N/A

No

N/A

To NE



Street 1 Name
CLEMS BRANCH DR
Stop Condition-Street 2
None
Street 2 Name
N/A
Stop Condition-Street 1
N/A

Possible Solutions:

Remove & Replace Entire Ramp.

Surveyor Notes:

N/A

PROW/ADA:

R304.5.1

N/A 1850.00

Landing Slope (%) Landing X Slope (%) Landing Curb? (Y/N) Shared Landing? **Gutter Ponding?** Gutter Lip Ht (in) Painted X Walk1? X Walk 1 Direction X Walk 1 Width (in) X Walk 1 Slope (%) X Walk 1 X Slope (%) Ramp inside XWalk1? Road Slope (%) Road X Slope (%) Any Obstructions? **Obstruction Type**

Compliance Description

Ramp Length (in)

Ramp Width (in)

Flare Slope LT (%)

Landing Length (in)

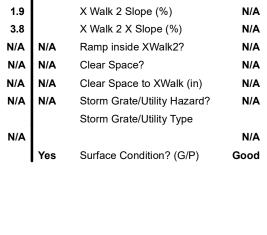
Landing Width (in)


Flare Traversable LT?

Flare Type LT

N/A

No







Total Cost:

