

## **Access Compliance Report Public Rights-of-Way** (Curb Ramps)



Intersection ID: N/A Main Street: FIVE KNOLLS DR Cross Street: MACDARA GLENN CT Location: NW ADA ID: B3F16AC6D96B Ramp Type: BlendTrans2 Initial Pass/Fail: Fail **Overall Compliance: No Severity Score:** 8.75

**Codes/Mitigation Info/Possible Solution** 

## Field Measurements/Component Compliance

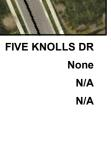


Street 1 Name Stop Condition-Street 1 Street 2 Name Stop Condition-Street 2 Remove & Replace Curb Ramp With Two New Directional Ramps or Equivalent.


Surveyor Notes:


Possible Solutions:

**CURB LIP 2.0** 









Compliance Description		Data	Comp	oliance	Description	Data
N/A	Ramp Length (in)	96.0	Yes	s BlendTrans Slope (%)		4.2
No	Ramp Width (in)	46.0	Yes	Blend	lTrans XSlope (%)	0.1
N/A	Flare Type LT	N/A	N/A	Flare	Type RT	N/A
N/A	Flare Slope LT (%)	N/A	N/A	Flare	Slope RT (%)	N/A
N/A	Flare Traversable LT?	N/A	N/A	Flare	Traversable RT?	N/A
N/A	Landing Length (in)	N/A	N/A	DWS	Provided?	N/A
N/A	Landing Width (in)	N/A	N/A	DWS	Contrast?	N/A
N/A	Landing Slope (%)	N/A	N/A	DWS	Length (in)	N/A
N/A	Landing X Slope (%)	N/A	N/A	DWS	Full Width?	N/A
N/A	Landing Curb? (Y/N)	N/A	N/A	DWS	Offset (in)	N/A
N/A	Shared Landing?	N/A				
N/A	Gutter Ponding?	N/A	N/A	Gutte	er Slope (%)	N/A
N/A	Gutter Lip Ht (in)	N/A	N/A	Gutte	er X Slope (%)	N/A
N/A	Painted X Walk1?	No	N/A	Paint	ed X Walk2?	N/A
	X Walk 1 Direction	To NE		X Wa	lk 2 Direction	N/A
	X Walk 1 Width (in)	N/A		X Wa	lk 2 Width (in)	N/A
	X Walk 1 Slope (%)	1.5		X Wa	lk 2 Slope (%)	N/A
	X Walk 1 X Slope (%)	1.4		X Wa	lk 2 X Slope (%)	N/A
N/A	Ramp inside XWalk1?	N/A	N/A	Ram	o inside XWalk2?	N/A
	Road Slope (%)	1.4		Clear	Space?	N/A
	Road X Slope (%)	1.5	N/A	Clear	Space to XWalk (in)	N/A
N/A	Any Obstructions?	N/A	N/A	Storn	n Grate/Utility Hazard?	N/A
	Obstruction Type			Storn	n Grate/Utility Type	
		N/A				N/A
			Yes	Surfa	ce Condition? (G/P)	Good
· d			No	Curb	Slope (%)	13.3