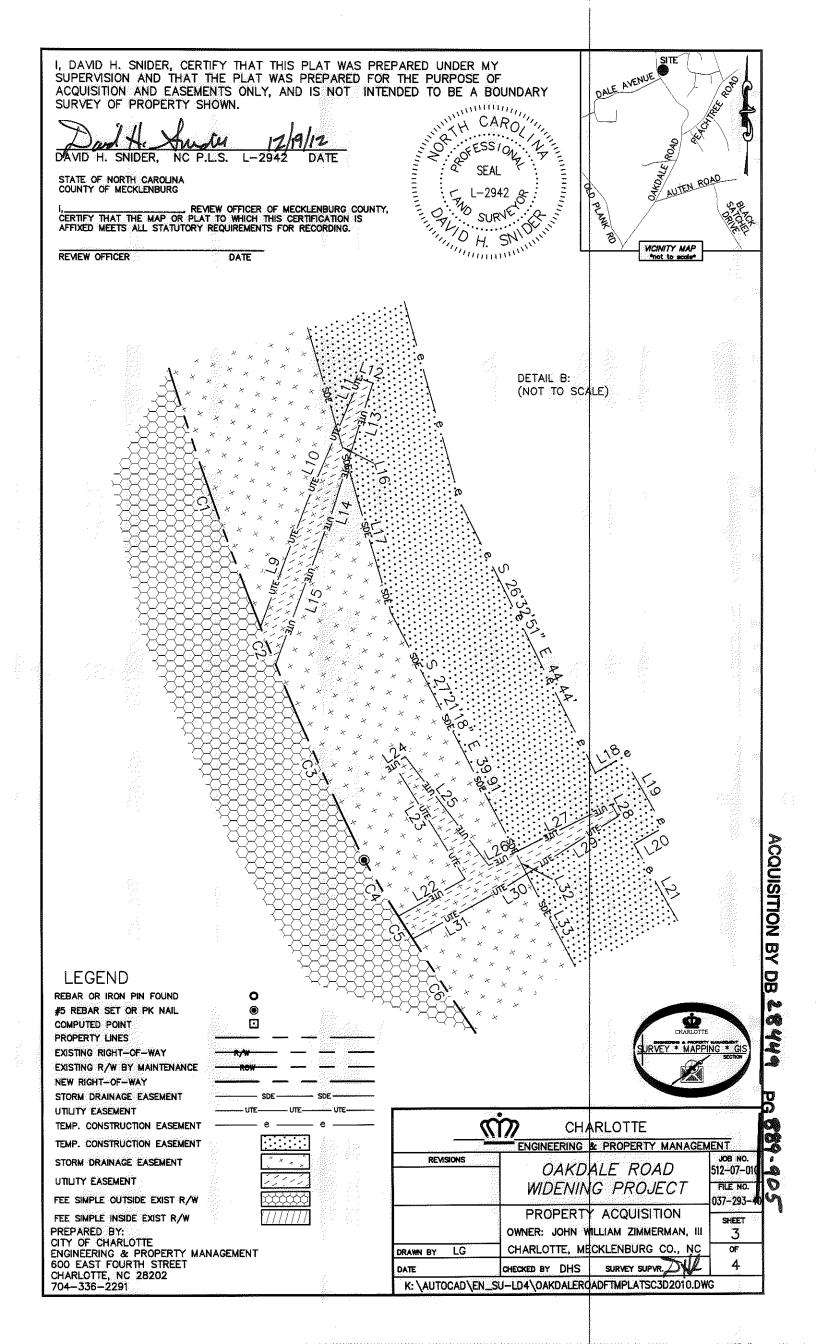


ACQUISITION BY DB 28449 PG 887:




I, DAVID H. SNIDER, CERTIFY THAT THIS PLAT WAS PREPARED UNDER MY SUPERVISION AND THAT THE PLAT WAS PREPARED FOR THE PURPOSE OF ACQUISITION AND EASEMENTS ONLY, AND IS NOT INTENDED TO BE A BOUNDARY SURVEY OF PROPERTY SHOWN.

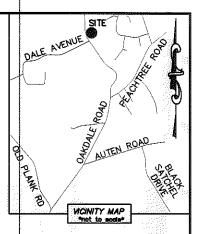
DAVID H. SNIDER, NC P.L.S. L-2942 DATE

STATE OF NORTH CAROLINA COUNTY OF MECKLENBURG

REVIEW OFFICER

DATE





and the state of t	and the September of the second				
	CURVE TAB	LE			
CURVE	RADIUS & ARC	CHORD			
C1	R=497.13 L=70.40'	S 17'42'43" E 70.34'			
C2	R=497.13 L=5.93'	S 22'06'38" E 5.93'			
C3	R=497.13 L=31.72'	S 24'16'49" E 31.72'			
C4	R=462.15 L=9.61	S 3111'58" E 9.61'			
C5	R=462.15 L=4.01'	S 32'02'36" E 4.00'			
C6	R=462.15 L=55.69'	S 35'44'37" E 55.65'			

		LINE	TABLE	ang dan		
LINE	LENGTH	BEARING	LINE	LENGTH		BEARING
(L1)	(10.60')	(N 00'04'10" W)	L18	4.71	N	60°09'54" E
L2	10.60'	N 00'16'02" E	L19	12.00	S	29°50'06" E
L3	14.37'	S 08'14'59" E	L20	5.03'	S	60°09'54" W
L4	21.14'	S 11"13'02" E	L21	57.14	S	29'27'05" E
L5	34.08'	S 11"13'02" E	L22	11.22'	N	60°49'03" E
L6	49.78'	S 18'53'41" E	L23	19.83'	N	31'40'34" W
L7	8.25'	S 01'12'36" E	L24	2.00'	N	55°25'56" E
L8	71.52'	S 0517'39" E	L25	20.20'	S	37°24'18" E
L9	19.49'	N 20'20'09" E	L26	4.37'	N.	63'39'20" E
L10	11.65'	N 23°11′54″ E	L27	15.83'	N	63'39'20" E
L11	8.37'	N 23"11'54" E	L28	2.00'	S	2910'57" E
L12	2.00'	S 69'39'51" E	L29	15.95'	S	57'55'36" W
L13	12.49'	S 17'28'25" W	L30	3.88'	S	57'55'36" W
<u>L</u> 14	7.54	S 17'28'25" W	L31	15.42'	S	60'49'03" W
L15	23.86'	S 20°20'09" W	L32	3.59'		27'21'18" E
L16	5.11'	S 16"10"56" E	L33	15.52	S	27'21'18" E
L17	22.78'	S 16'10'56" E	L34	41.77'	S	23'35'02" E



PREPARED BY:
CITY OF CHARLOTTE
ENGINEERING & PROPERTY MANAGEMENT
600 EAST FOURTH STREET
CHARLOTTE, NC 28202
704-336-2291

	and the state of t	
	CHARLOTTE	
	ENGINEERING & PROPERTY MANA	GEMENT
REVISIONS	OAKDALE ROAD	JOB NO. 512-07-010
	WIDENING PROJECT	FILE NO. 037-293-4
	PROPERTY ACQUISITION	SHEET
	OWNER: JOHN WILLIAM ZIMMERMAN,	111 4
DRAWN BY LG	CHARLOTTE, MECKLENBURG CO., I	NC OF
DATE	CHECKED BY DHS SURVEY SUPVR.	4
K: \AUTOCAD\EN	_SU-LD4\OAKDALEROADFTMPLATSC3D2010	D.DWG