

I MICHAEL D. CASE, CERTIFY THAT THIS PLAT WAS PREPARED UNDER MY SUPERVISION AND THAT THE PLAT WAS PREPARED FOR THE PURPOSE OF ACQUISITION AND EASEMENTS ONLY, AND IS NOT INTENDED TO BE A BOUNDARY SURVEY OF PROPERTY SHOWN.

Mandle W 7.79.70/1 MICHAEL D. CASE, NC P.L.S. L-2828, DATE

STATE OF NORTH CAROLINA MECKLENBURG COUNTY

I, REVIEW OFFICER OF MECKLENBURG COUNTY, CERTIFY THAT THE MAP OR PLAT TO WHICH THIS CERTIFICATION IS AFFIXED MEETS ALL STATUTORY REQUIREMENTS FOR RECORDING,

- BEARINGS AND DISTANCES SHOWN
   IN PARENTHESES ARE BASED ON
   RECORDED MAP INFORMATION.
   TOTAL AREA 773,171 SQ.I
- 3) UTILITY EASEMENT

NOTE:

- 773,171 SQ.FT. 120 SQ.FT.
- 4) AREA REMAINING

773,171 SQ.FT.

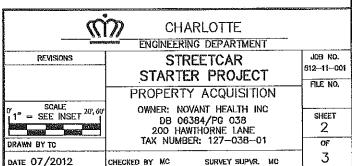
SEAL L-2828 & SURVE OF SURVE

REVIEW OFFICER

DATE

C SEPI ENGINEERING & CONSTRUCTION

PREPARED BY:
SEPI ENGINEERING
& CONSTRUCTION, INC.
5960 FAIRVIEW RD, SUITE 102
CHARLOTTE, NC 28210
TEL: 704-714-4880
FAX: 704-714-4885
COMPANY LICENSE C-2197



ACQUISITION BY DB  $\frac{\lambda 803!}{100}$  PG  $\frac{0.1}{100}$ 

Streetcar\dwg\Real Estate Plat Starter Charlotte CH10.002.00

EXISTING REBAR FOUND-EIR

EXISTING ELECTRIC EASEMENT

EXISTING RIGHT-OF-WAY LINE

EXISTING PROPERTY LINE

COMPUTED POINT

EXISTING PK NAIL

UTILITY EASEMENT

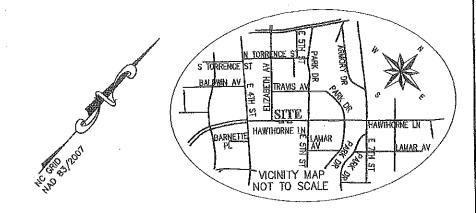
UTILITY EASEMENT

0

EXISTING PERMANENT SIDEWALK UTILITY EASEMENT

LINE TABLE			LINE TABLE		
LINE	BEARING	DISTANCE	LINE	BEARING	DISTANCE
L1	S 68"11'08" W	144.48'	L11	N 86'11'13" E	12.75'
1	(S68'39'58"W)	(144.48')		(N86°40'03"E)	(12.75')
L2	S 73'25'10" W	63.15'	L12	S 61'42'56" W	2,00'
	(S73°54'00"W)	(63.15')		[S61'42'22"W]	[2.00']
L3	N 80'30'10" W	87.72'	L13	S 85'30'58" E	7.00'
	(N80°01'12"W)	(87.72')		[S85'31'32"E]	[7.00']
L4	N 80°21'15" W	133,88'	L14	N 04°29'02" E	14.00'
	(N79°52'25"W)	(133.88')		[N04"28'28"E]	[14.00']
L5	N 85°35'56" W	62,45	L15	N 85'30'58" W	7.00′
	(N85'07'06"W)	(62.45')		[N85°31'32"W]	[7.00']
L6	S 74"17'38" W	50,00	L16	N 43'09'55" E	25.00'
ł	(S74*46'28"W)	(50.00')		[N43°09'21"E]	[25.00']
L7	S 59°21'05" W	50.00'	L17	N 45'19'28" E	30.03'
	(559'49'55"W)	(50.00')		[N 4518'54" E]	
L8	S 63'27'12" W	93.42	L18	N 821313" E	34.03'
	[S63'26'21"W]	[93,39']		[N 8212'39" E]	[34.03']
L9	S 54'00'18" W	75.88'	L19	N 14"11"11" E	20.41
L	[S53'59'15"W]	[75.88']		[N1410'37"E]	[20.41']
L10	N 82'54'20" W	23,85	L20	N 44°22′51" W	10.00'
	[N82'55'23"W]	[23.85']		[N44*23'25"W]	[10.00']
			L21	S 44°22'51" E	10.00'
			L22	S 45°37'09" W	6.95'
			. L23	N 44°22'51" W	10,00'
			L24	S 44°22'51" E	5.00'
			L25	S 45'37'09" W	10.00'
			L26	N 44°22'51" W	5.00'

CURVE TABLE							
CURVE	RADIUS	LENGTH	CHORD	BEARING			
C1	30.00'	57.81	49.27'	S 12 58 41" W			
	(30.00')	(57.81')	N/A	N/A			
C2	65.68	15.18'	15.15	S 80'02'26" W			
,	(65.68')	(15.18')	N/A	N/A			
C3	668.79	149.79'	149.48'	N 86°55'19" W			
	(668.79')	(149.79')	N/A	N/A			
C4	38.00'	12.14	12.09	N 37*26'04" W			
, .	[38.00']	[12.14']	[12.09']	[N37'26'38"W]			
C5	40.00'	15.84'	15.74	N 16°56'36" W			
	[40.00'']	[15.84']	[15.74]	[N16°57'10"W]			
C6	40.00'	20.08'	19.87'	N 28'47'02" E			
	[40.00"]	[20.08"]	[19.87]	[N28'55'56"E]			



I MICHAEL D. CASE, CERTIFY THAT THIS PLAT WAS PREPARED UNDER MY SUPERVISION AND THAT THE PLAT WAS PREPARED FOR THE PURPOSE OF ACQUISITION AND EASEMENTS ONLY, AND IS NOT INTENDED TO BE A BOUNDARY SURVEY OF PROPERTY SHOWN.

MCHAEL D. CASE, NC P.L.S. L-2828, DATE

STATE OF NORTH CAROLINA MECKLENBURG COUNTY

I, REVIEW OFFICER OF
MECKLENBURG COUNTY, CERTIFY THAT THE MAP OR
PLAT TO WHICH THIS CERTIFICATION IS AFFIXED MEETS
ALL STATUTORY REQUIREMENTS FOR RECORDING.

\_\_NOTE:\_\_

- BEARINGS AND DISTANCES SHOWN IN PARENTHESES ARE BASED ON RECORDED MAP INFORMATION.
- TOTAL AREA 773,171 SQ.FT.
- UTILITY EASEMENT 120 SQ.FT.
- 4) AREA REMAINING 773,171 SQ.FT.

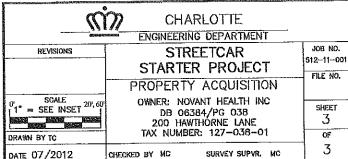
CAROLINA CAR

REVIEW OFFICER

DATE



PREPARED BY:
SEPI ENGINEERING
& CONSTRUCTION, INC.
5960 FAIRVIEW RD, SUITE 102
CHARLOTTE, NC 28210
TEL: 704-714-4880
FAX: 704-714-4885
COMPANY LICENSE C-2197



LEGEND
DEED 6384, PAGE 038 (N00'00'00"E)
DEED 7548, PAGE 524 [N00'00'00"E]
TOTAL (T)
EXISTING REBAR FOUND—EIR O
COMPUTED POINT 
EXISTING PK NAIL 
EXISTING ELECTRIC EASEMENT
EXISTING PERMANENT SIDEWALK UTILITY EASEMENT

UTILITY EASEMENT

UTILITY EASEMENT

EXISTING RIGHT-OF-WAY LINE

EXISTING PROPERTY LINE

Plat

Streetcar

IT ////

ACQUISITION BY DB 18031 PG 01