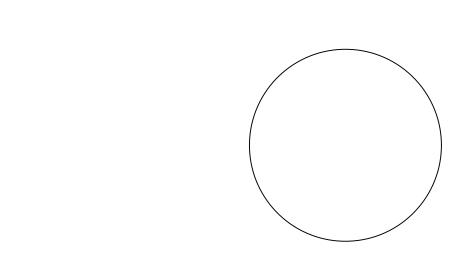
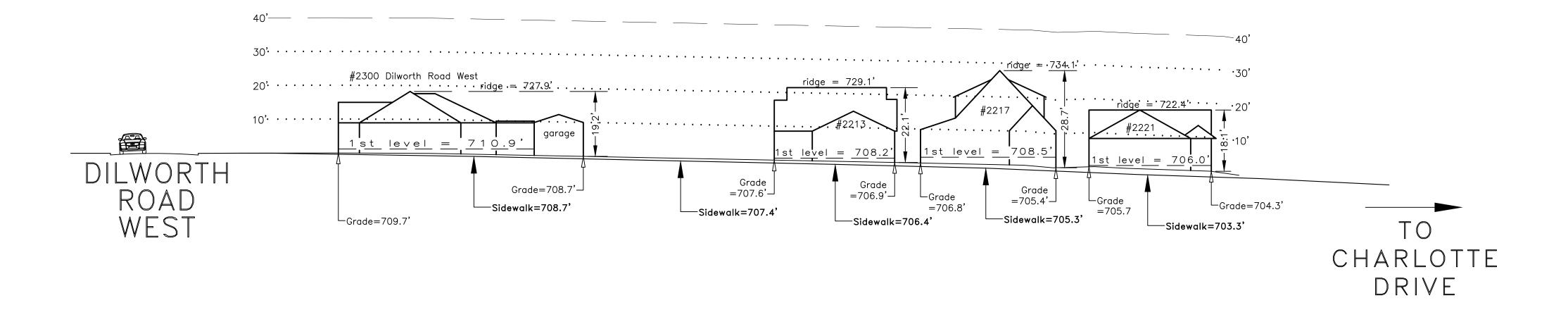
I hereby certify that this schematic drawing was prepared based on field—surveyed elevation measurements of the points shown hereon. This map is not intended to meet G.S. 47—30 recording requirements.

This _____, day of _____, 2017.

PRELIMINARY FOR REVIEW PURPOSES ONLY

Andrew G. Zoutewelle
Professional Land Surveyor
NC License No. L—3098





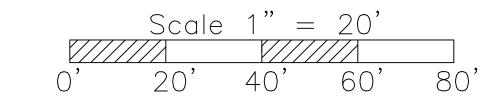
LEDGEWOOD LANE

A.G. ZOUTEWELLE SURVEYORS

1418 East Fifth St. Charlotte, NC 28204
Phone: 704-372-9444 Fax: 704-372-9555
Firm Licensure Number C-1054

Building Heights Sketch of 2200 BLOCK of LEDGEWOOD LANE FACING SOUTHEAST — ODD SIDE CHARLOTTE, MECKLENBURG COUNTY, N.C. Charlotte—Mecklenburg Planning Department

for Charlotte-Mecklenburg Planning Department November 1, 2017



General Notes:

1. The purpose of this Building Heights Sketch is to show existing building facade heights relative to the elevation points at the public sidewalk or top of curb, front yard grade ("Grade"), 1st level, and ridgeline of the houses depicted hereon. No rearyard or sideyard measurements were made. The heights shown hereon were derived from indirect measurements and are not intended for structural design.

2. The vertical datum for these elevation measurements is the North American Vertical Datum of 1988 (i.e., sea level). All other information and graphics are conceptual in nature and are not intended to represent accurate architectural or landscape features.